
ENJOY.

EXPLORE.

PRESERVE.







P

Glenthorne National Park -Ityamaiitpinna Yarta





Gentle hills. No bushwalking



bushwalking experience required.



BOUNDARY LOOP - 10.5km -





INTERMEDIATE Suitable for skilled mountain bikers.





LEGEND



LINK TRAIL

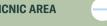
STREAM

WATER BOUNDARY

PUBLIC AREA



















DRY WEATHER CROSSING ONLY



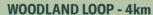


GRADE 2

experience required.



Suitable for beginner mountain





Short steep hills. Some



Suitable for beginner mountain





Very steep hills. Bushwalking experience recommended.





CHANDLERS HILL ROAD

BLACK ROAD



0.5



(†ů

HAPPY VALLEY **RESERVOIR**

CHANDLERS HILL ROAD



WINDEBANKS ROAD

